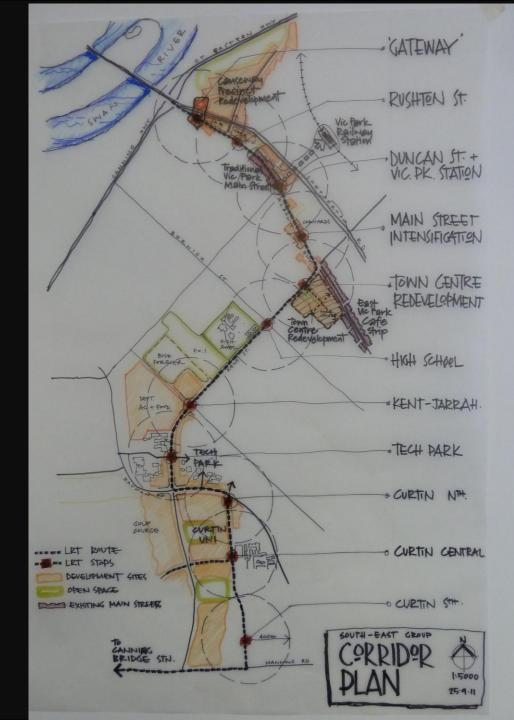
ACNU Masterclass

25 September 2011

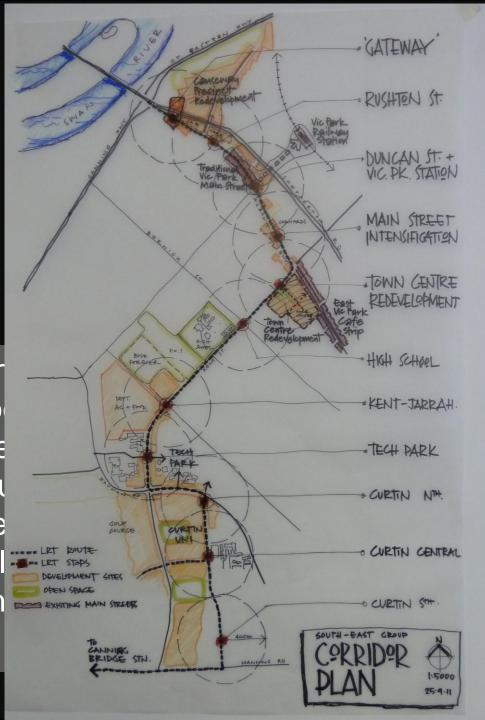
SOUTH EAST ROUTE



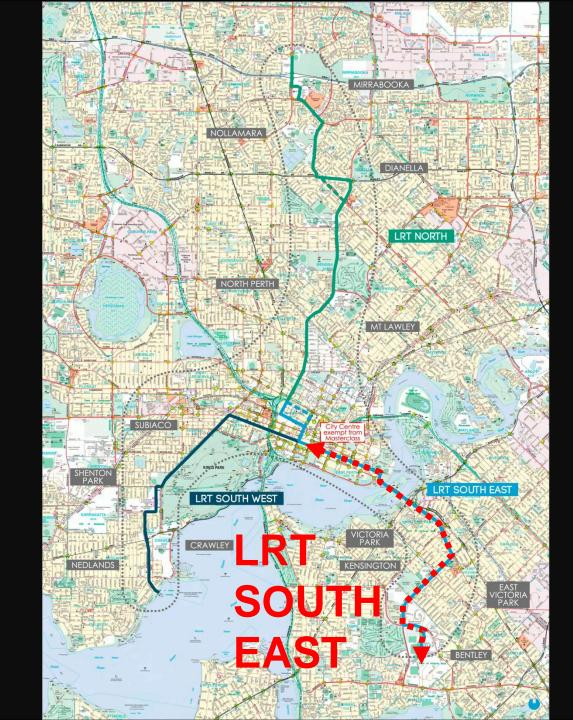
ACNU Masterclass

25 September 2011

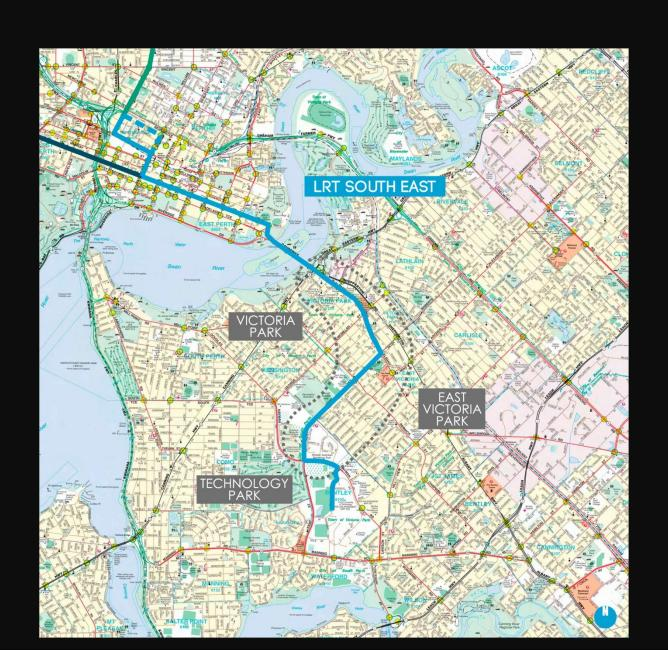
Light Rail is a friend of urbar Stops become new urban for integrate disparate, separate sides of a road with better que density development (with le parking) in good places, earliedevelopment sequence (if the precedes development



CONTEXT



LRT SOUTH EAST



EXISTING – CAUSEWAY END









EXISTING - DUNCAN ST











EXISTING – ALBANY HWY + KENT











EXISTING – TECH PARK + CURTIN



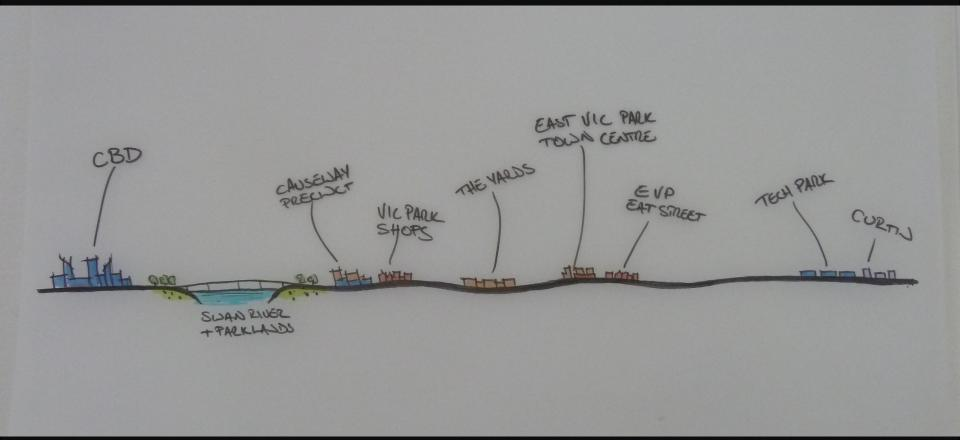






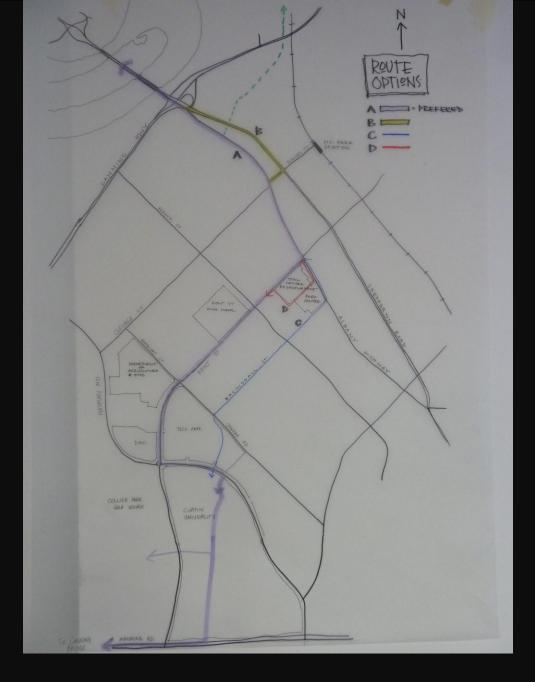


RHYTHM OF THE JOURNEY



KEY DESTINATIONS
CAUSWAY, ALBANY HWY, VIC PARK TOWN CENTRE, UNIVERSITY
TECH PARK INTEGRATION,
ALL DEVELOPMENT OPPORTUNITIES

ROUTE OPTIONS

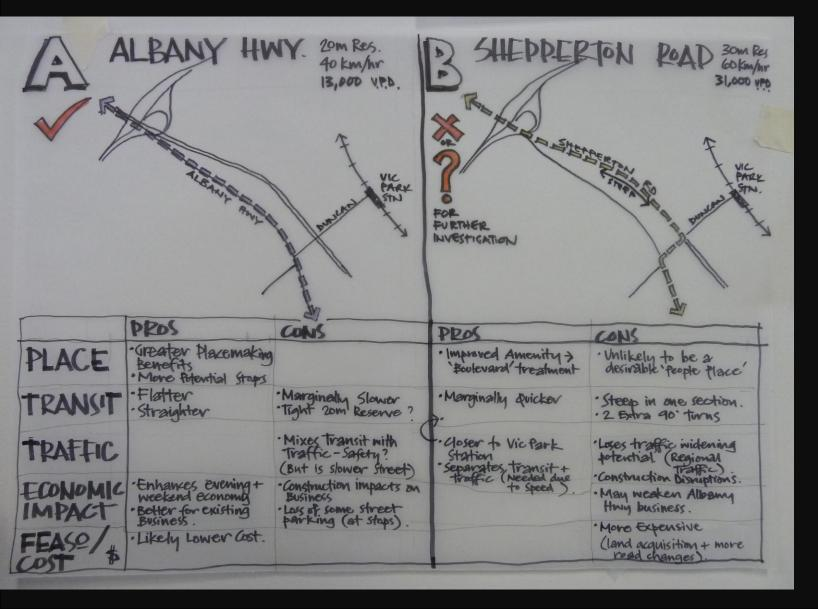


TWO MAIN CHOICES ALBANY VS SHEPPERTON

ALBANY vs SHEPPERTON



THE MATRIX – ALBANY VS SHEPPERTON

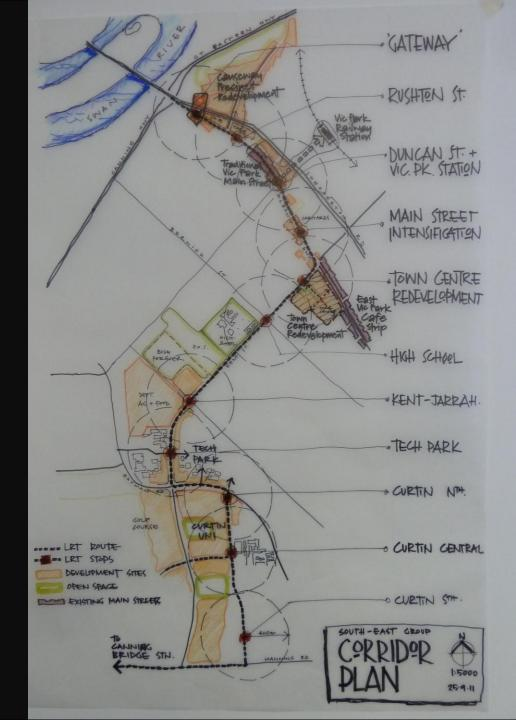


OPPORTUNITIES

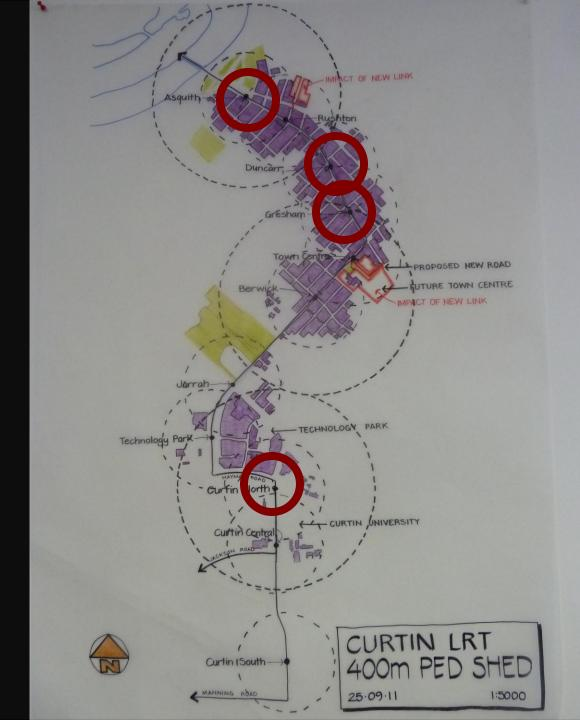
Corridor Plan
 Stops at 400m centres
 11 stops in all, 3 in Curtin
 University

TOTAL YIELDS:
 9,500 Residential
 Dwelling Units

163,000 sqm Retail / Mixed Use / Commercial



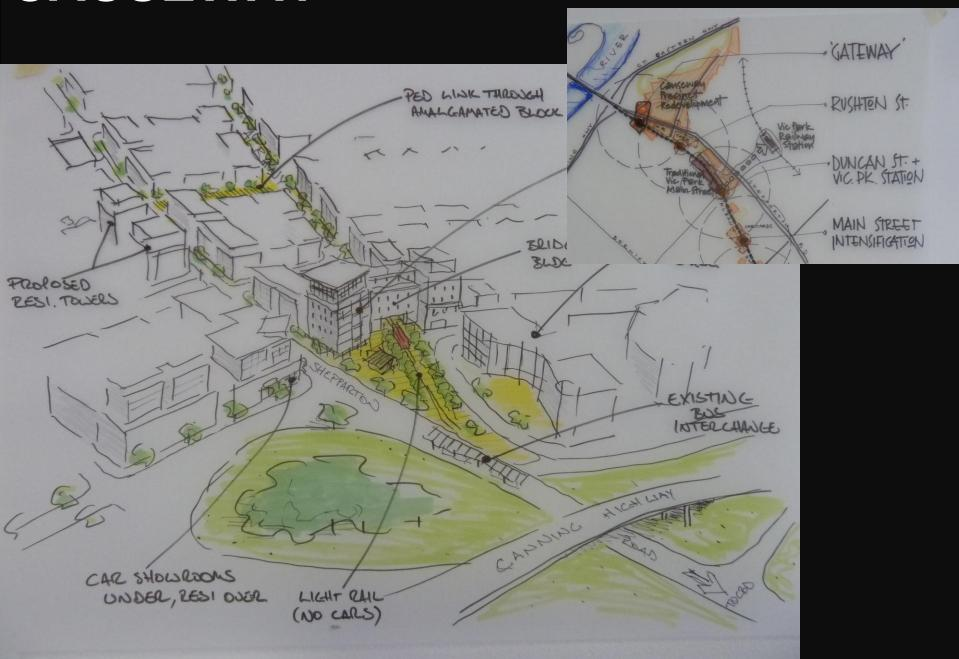
STOPS + PED SHED



CAUSEWAY PRECINCT



CAUSEWAY



CAUSEWAY mixed-use urban car yards

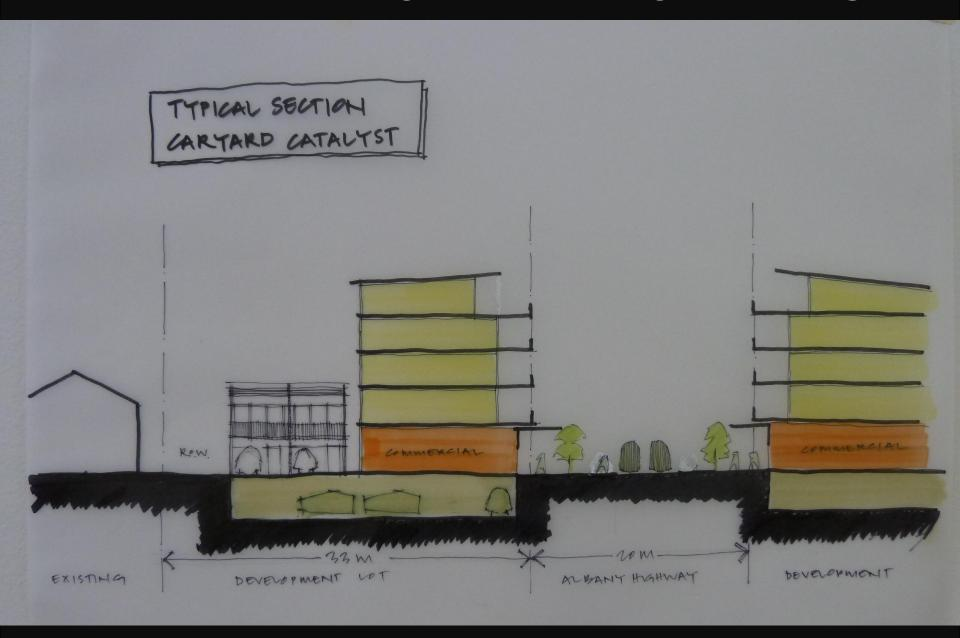


ALBANY HWY CARYARD CATALYST





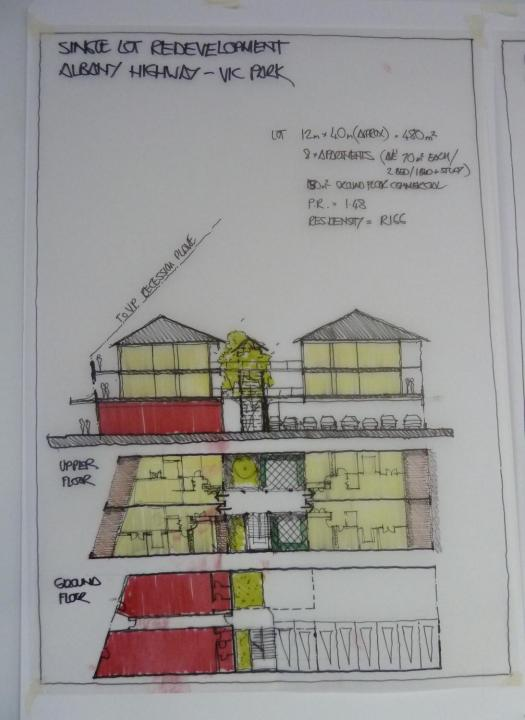
ALBANY HWY – CARYARD CATALYST



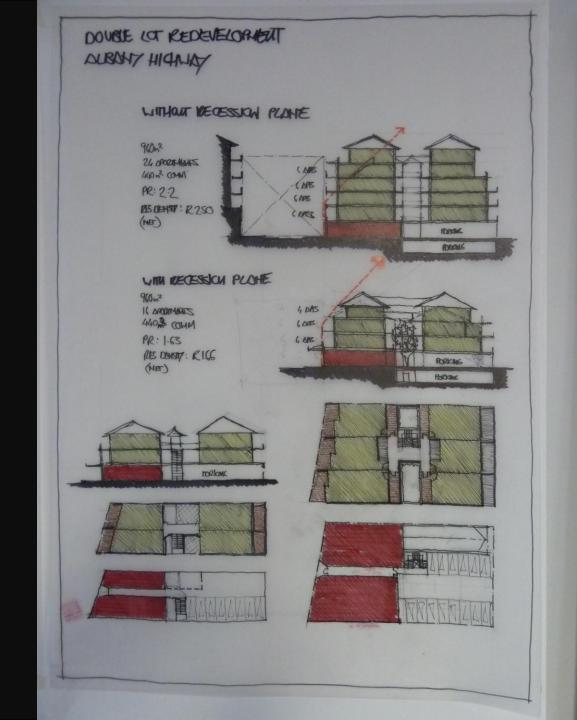
STOP / STATION PLANS



ALBANY HWY SINGLE LOT



ALBANY HWY DOUBLE LOT



CURTILONA



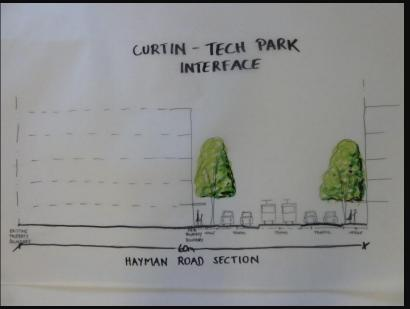
CURTILONA PRECINCT



CURTILONA

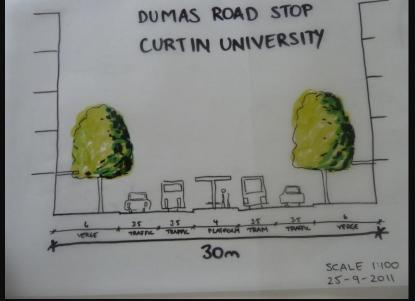


CURTILONA SECTIONS









IS SHEPPARTON BETTER????



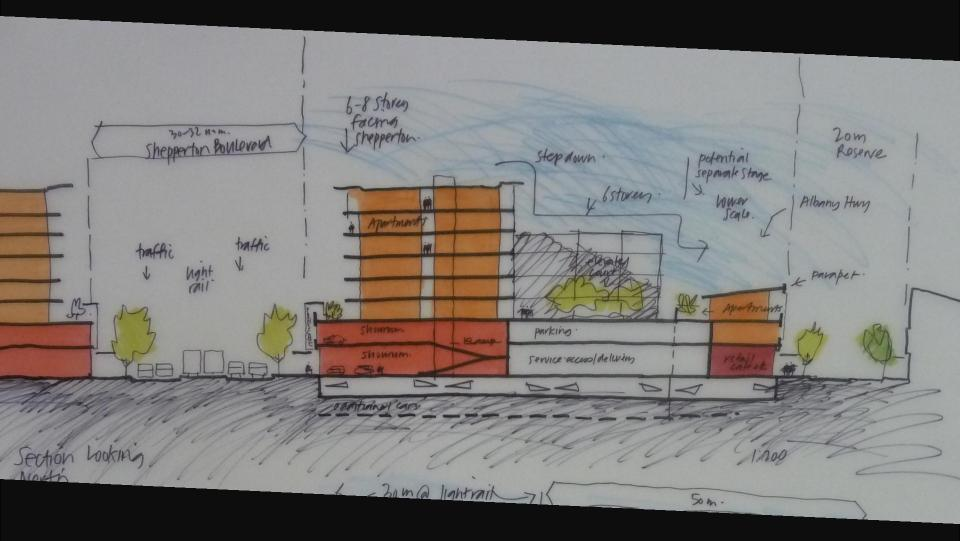
LIGHT RAIL AS A CATALYST FOR DEVELOPMENT (AND THE RIGHT KIND OF DEVELOPMENT)

IS SHEPPARTON BETTER????



LIGHT RAIL AS A CATALYST FOR DEVELOPMENT (AND THE RIGHT KIND OF DEVELOPMENT)

SHEPPERTON SECTION

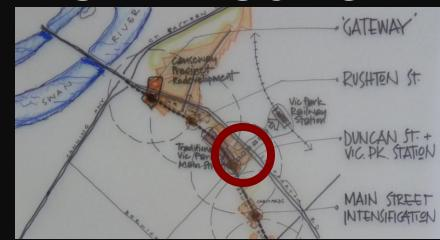


And transition development down to Albany Hwy

ALBANY HWY – CARYARD CATALYST



DUNCAN ST CATALYST PROJECT





DUNCAN ST CATALYST PROJECT



ACNU Masterclass

25 September 2011

SOUTH EAST ROUTE

THANKS TEAM FOR YOUR ENT

